Brackish Groundwater Data Collection

Upper Coastal Plains: Sparta Aquifer, East Texas

February 8, 2021 GMA 11 meeting Virtual Presented by Sydney Weitkunat, PG Brackish Resources Aquifer Characterization System (BRACS)





UCPE Team Members

• Kristie Laughlin, PG – Project Manager

Geoscientist

Kristie.Laughlin@twdb.Texas.gov

- Olga Bauer (in process of obtaining PG)
 Hydrologist
 Olga.Bauer@twdb.Texas.gov
- Sydney Weitkunat, PG

Geoscientist

Sydney.weitkunat@twdb.Texas.gov

www.twdb.texas.gov



2



The following presentation is based upon professional research and analysis within the scope of the Texas Water Development Board's statutory responsibilities and priorities but, unless specifically noted, does not necessarily reflect official Board positions or decisions.

www.twdb.texas.gov

@twdb



Presentation Outline

Introduction to mapping brackish groundwater in the Upper Coastal Plain (East) Aquifers

- What is brackish groundwater?
- BRACS Study Process Overview
- > Aquifer overview
- Data collected and data gaps
- Anticipated challenges

Questions, comments, stakeholder input

Brackish Groundwater

		Groundwater Salinity Classification	Salinity Zone Code	Total Dissolved Solids (milligrams per liter)	
	- PWS >	Fresh	FR	0 to 1,000	
DRACNION	BUQ >	Slightly Saline	SS	1,000 to 3,000	
		Moderately Saline	MS	3,000 to 10,000	
	USDW >	Very Saline	VS	10,000 to 35,000	Convetor
		Brine	BR	Greater than 35,000	← Seawater

PWS: Public Water System threshold for fresh water, TX Commission on Environmental Quality BUQ: Base Useable Quality water, TX Railroad Commission USDW: Underground Source Drinking Water, US Environmental Protection Agency

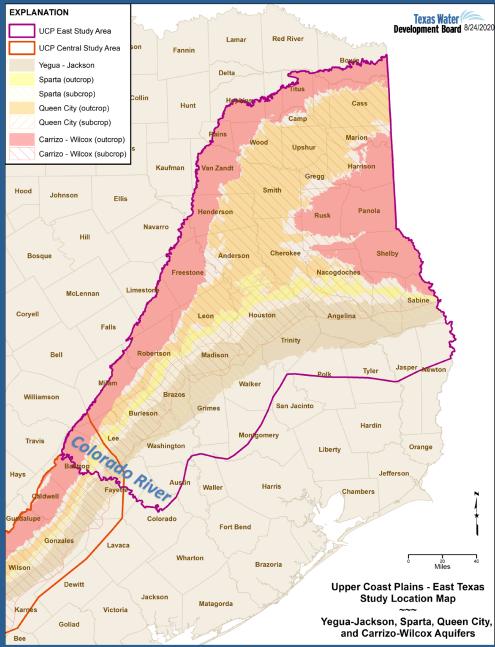
modified from Winslow and Kister (1956) USGS WSP 1365 5

Brackish Groundwater Production Zones (BGPZ) Process "Bird's-Eye" Overview 84th Texas Legislature, 2015

- 1) Map & characterize the aquifer
- 2) Evaluate the aquifer for brackish groundwater production zones (BGPZs)
- 3) Recommend potential BGPZs to the EA & Board approves



Upper Coastal Plains East Study Extent

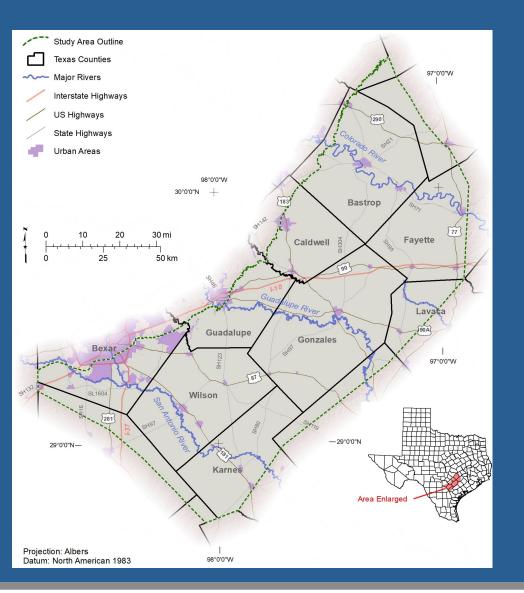


Regional Stratigraphic Nomenclature

PERIOD	EPOCH	HYDROSTRATIGRAPHIC UNITS	
Quaternary	Post-Eocene	Quaternary Alluvium	
		Younger Units	
	Eocene	Sparta Sand	
		Weches Formation	
		Queen City Sand	
Tertiary		Reklaw Formation	
		Carrizo Sand	
		Upper Wilcox	
		Middle Wilcox	
	Paleocene	Lower Wilcox	
	Post-Paleocene	Midway Group and Older Units	

Source: GAM Conceptual Model for Northern Portion of the Queen City, Sparta and Carrizo-Wilcox Aquifers (Schorr and others, 2020).

UCP Central BRACS Study: Lessons Learned



- 8 stratigraphic units mapped (Yegua, Cook Mountain, Sparta, Weches, Queen City, Reklaw, Carrizo, Wilcox)
- 4 aquifers (Yegua-Jackson, Sparta, Queen City, Carrizo-Wilcox)
- A BRACS study is not a GAM vertical distribution of salinity is not a consistent gradient
- Less is more split into smaller focused reports for clarity

 Yegua - Jackson
 Sparta (current)
 Queen City
 Carrizo-Wilcox



Brackish Groundwater in Aquifers of the Upper Coastal Plains, Central Texas

John E. Meyer, P.G., Andrea D. Croskrey, P.G., Alysa K. Suydam, P.G., and Nathaniel van Oort

Report 385 December 2020 Texas Water Development Board www.twdb.texas.gov



http://www.twdb.texas.gov/publications/report s/numbered_reports/doc/R385/report385.asp

All BRACS data is managed in an MS **Access Database** available for download https://www.twdb.tex as.gov/innovativewate r/bracs/database.asp

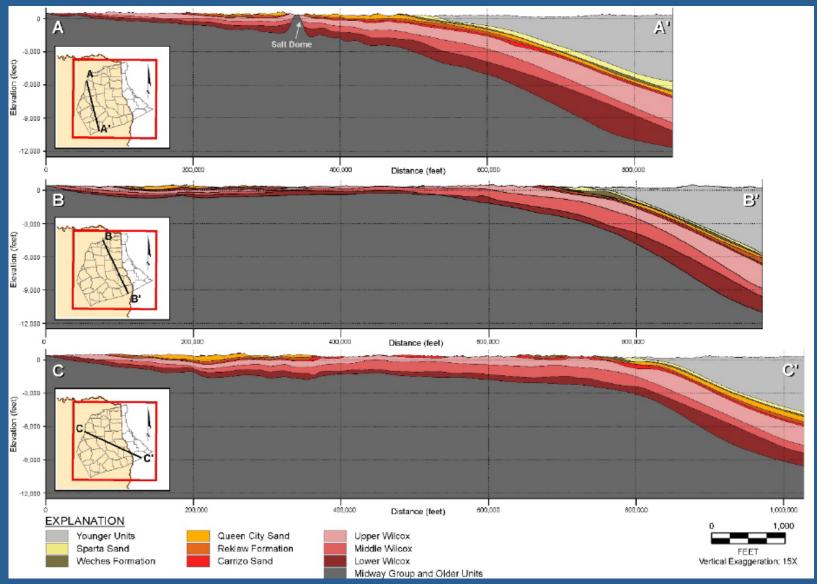




Upper Coastal Plains (East) Aquifers

- 4 aquifers: Yegua-Jackson, Sparta, Queen City, Carrizo-Wilcox Aquifers
- General lithology: sands, silts, clays, with greensands and lignites
- Current aquifer extents map total dissolved solids (TDS) range up to 3,000 mg/L

Cross Sections



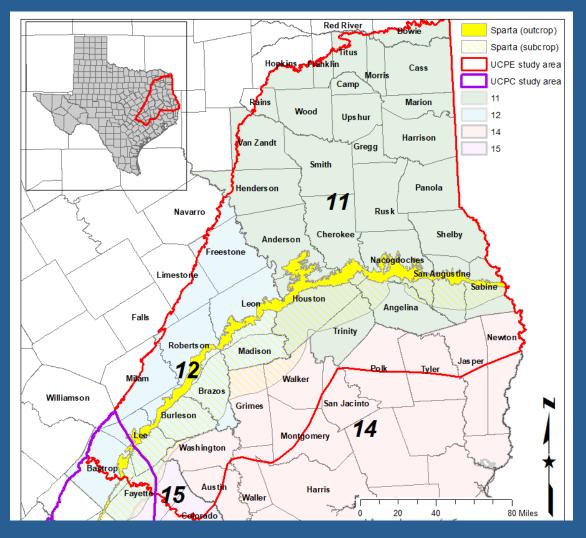
Source: GAM Conceptual Model for Northern Portion of the Queen City, Sparta and Carrizo-Wilcox Aquifers (Schorr and others, 2020).

Data Collected (so far) and Data Gaps

Upper Coastal Plains East Study Area

Groups within our study area include:

- GMA 11
- GMA 12
- GMA 14
- GMA 15







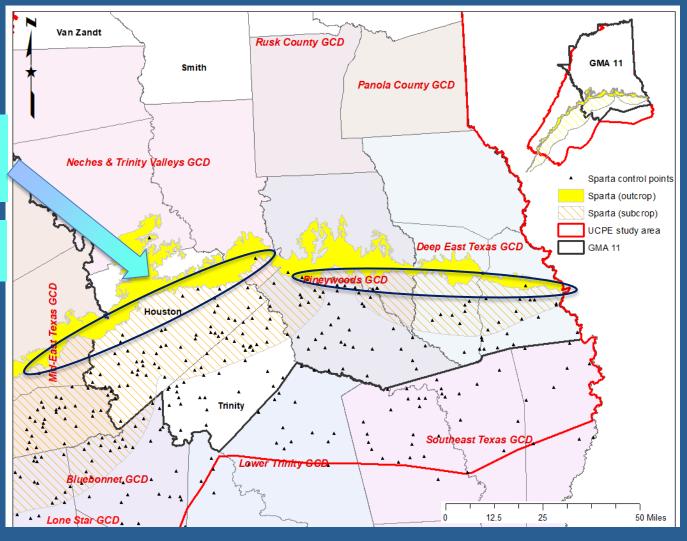
Sparta BRACS Stratigraphic Control Points and Data Gaps

Data Gaps:

 Outcrop and shallow downdip geophysical logs

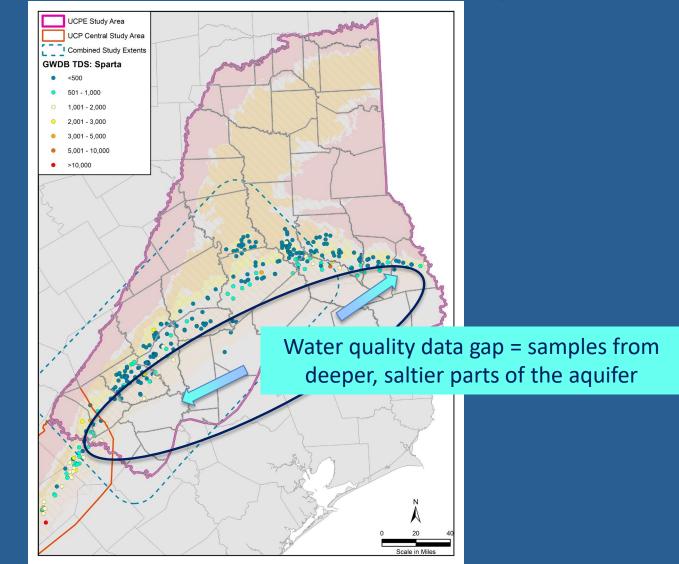
• Wells with porosity and gamma ray logs

We encourage GCDs and any other stakeholder to share non-proprietary geophysical log data and water quality data that is not in the TWDB GWDB for inclusion in future studies





TWDB Groundwater Database: Sparta TDS



Texas Water

Development Board



Anticipated Challenges

- Structural anomalies
- Data gap near outcrop
- Few porosity logs
- Calculated TDS methodology

Next Steps: Sparta Aquifer, East Texas

- Map stratigraphy, lithology, measured water quality, calculated water quality, and aquifer properties
- Calculate the volume of fresh, slightly saline, moderately saline, and very saline groundwater
- Host stakeholder meetings

Questions, Comments, and Input from Stakeholders

Sydney Weitkunat 281-433-1226 (cell) sydney.weitkunat@twdb.texas.gov

Kristie Laughlin 512-475-1748 kristie.laughlin@twdb.texas.gov

Olga Bauer 512-475-1611 olga.bauer@twdb.texas.gov

https://www.twdb.texas.gov/innovativewater/bracs/studies/UCPE/index.asp





aquifers of the upper coastal plains of texas



edited by William R. Hutchison Sarah C. Davidson Brenner J. Brown Robert E. Mace

October 2009

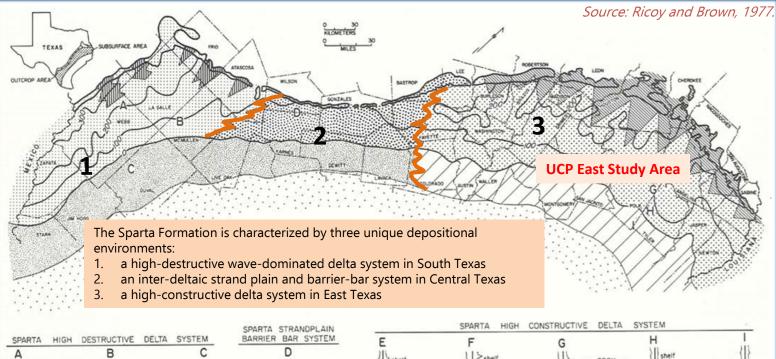
Texas Water Development Board P.O. Box 13231, Capitol Station Austin, Texas 78711-3231

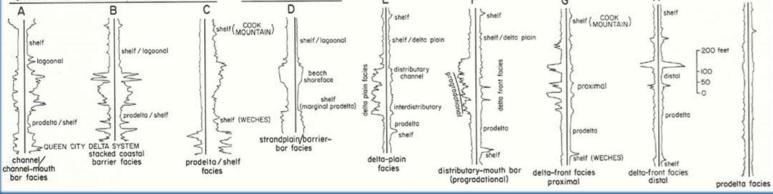






Sparta Depositional Zones – Maybe use a GAM version of the Ricoy sand map?







Brackish Groundwater Production Zones (BGPZ) 84th Texas Legislature, 2015

Directed TWDB to:

- ✓ Define brackish groundwater production zones
- ✓ Estimate productivity over 30- & 50-year periods
- Recommend groundwater monitoring
- Work with stakeholders and groundwater conservation districts
- ✓ Complete four aquifers December 2016
- ✓ Complete all aquifers December 2022

http://www.twdb.texas.gov/innovativewater/bracs/HB30.asp



Brackish Groundwater Production Zones (BGPZ) 86th Texas Legislature, 2019

- Appropriated \$2 million to the TWDB to support designation of brackish groundwater production zones in aquifers of the state, excluding the Dockum Aquifer
- ✓ Passed Senate Bill 1041 that extended the deadline to complete zone designations from December 1, 2022, to December 1, 2032
- Passed House Bill 722 that established a permitting framework for developing water supplies from TWDB-designated brackish groundwater productions zones





Brackish Groundwater Production Zones

Criteria designation:

Must have brackish water	In areas of the state with moderate to high availability and productivity
Must have hydrogeologic barriers	sufficient to prevent significant impacts to fresh water availability or quality
Cannot be within these boundaries	Edwards Aquifer within the Edwards Aquifer Authority, Barton Springs-Edwards Aquifer Conservation District, Harris-Galveston Subsidence District, or Fort Bend Subsidence District
Cannot be already in use	Brackish water already serving as a significant source of water supply for municipal, domestic, or agricultural
Cannot be used for wastewater injection	permitted under Title 2 of Texas Water Code, Chapter 27

